#### Appendix no. 1

**Tree Preservation Order No.467 (2010)** 

### CITY COUNCIL OF LANCASTER TREE PRESERVATION ORDER NO. 467 (2010)

----ooOog-----

I hereby certify that this is a true copy of the original order. Att. Kending 6 22/2/6.

RELATING TO TREES LOCATED AT

PROPOSED WIND TURBINE PROJECT SITE LANCASTER UNIVERSITY

BAILRIGG LANE
LANCASTER

TOWN HALL LANCASTER
LA1 1PJ

#### SCHEDULE 1

# SPECIFICATION OF TREES

# Trees specified individually (encircled in black on the map)

Reform	(encircled	(encircled in black on the map)	
Reference on map	Description	Situation	
	Sycamore		
T2	Alder	Land at Lancaster University, Lancaster	
Т3	Oak	Land at Lancaster University, Lancaster	
T4	Oak	Land at Lancaster University, Lancaster	
T5	Sycamore	Land at Lancaster University, Lancaster	
T6	Oak	Land at Lancaster University, Lancaster	
T7	Oak	Land at Lancaster University, Lancaster	
	Trees specified by referent (within a dotted black line	Land at Lancaster University, Lancaster	

# (within a dotted black line on the map)

Reference on map	5	and the on the map)
,	Description	Situation

### Groups of trees

(within a broken black line on the map)


Reference on map	the control black line of	on the map)
endrence on map	Description (including number of trees in the group)	Situation

#### Woodlands

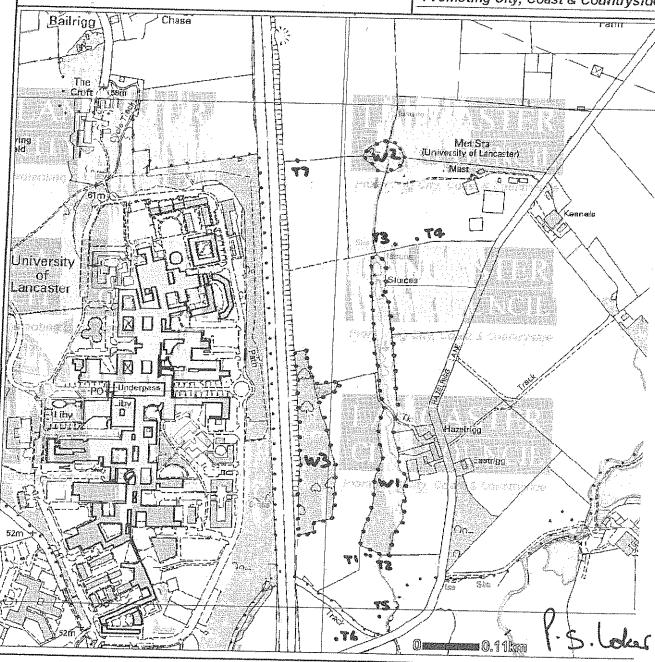
(within a continuous black line on the map)

Reference on map	(Within a continuous black line on the map)		
W1	Description	Situation	
W2	Sycamore, Birch, Alder, Oak, Beech, Rowan, Holly, Hawthorn, Blackthoi	Beck Wood Lancaster University n Lancaster	
	Mixed Species Broadleaf	North Copse Lancaster University Lancaster	
	Mixed Broadleaf Oak, Ash, Cherry Birch, Beech, Hazel Hawthorn, Holly	Motorway Wood Lancaster University Lancaster	

Proposed Wind Turbine Project Site Lancaster University, Bailrigg Lane, Lancaster

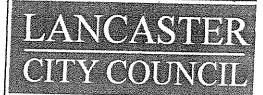


Promoting City, Coast & Countryside

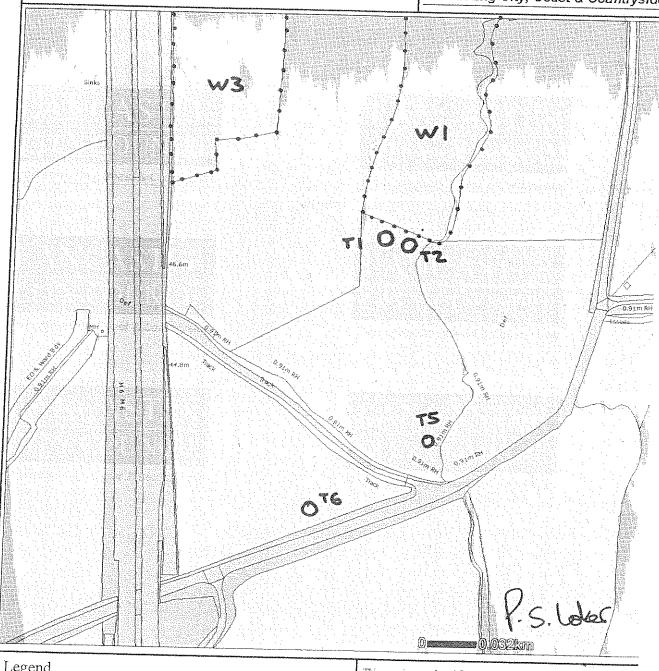


Legend

Proposed Wind Turbine Project Site Lancaster University, Bailrigg Lane, Lancaster



Promoting City, Coast & Countryside



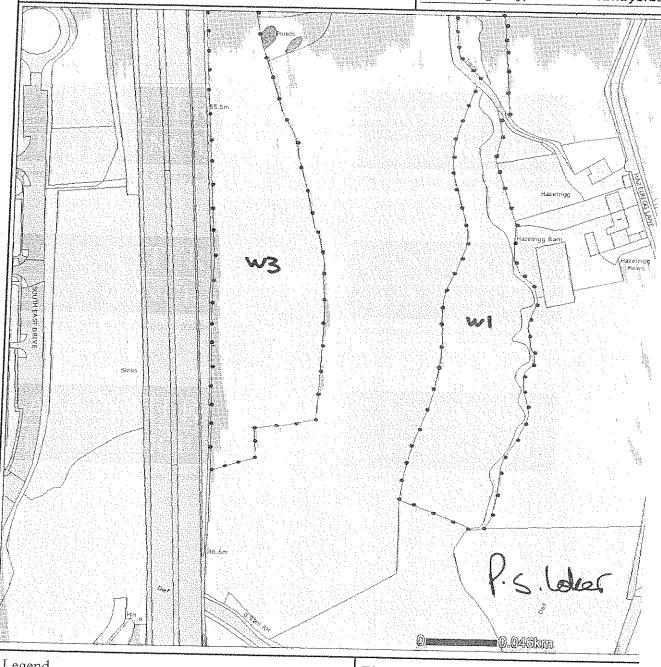
Legend

Map Infor	mation	
Scale:	1: 2500	
Date:	12.2.2010	

Proposed Wind Turbine Project Site Lancaster University, Bailrigg Lane, Lancaster




Promoting City, Coast & Countryside



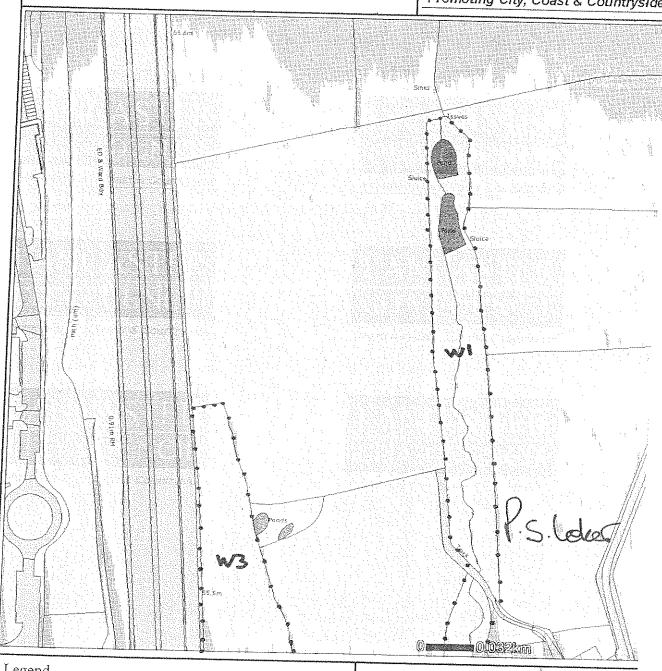
Legend

***************************************	Map Infor	mation
	Scale:	1: 2500
The state of the s	Date:	12.2.2010

Proposed Wind Turbine Project Site Lancaster University, Bailrigg Lane, Lancaster



Promoting City, Coast & Countryside



Legend

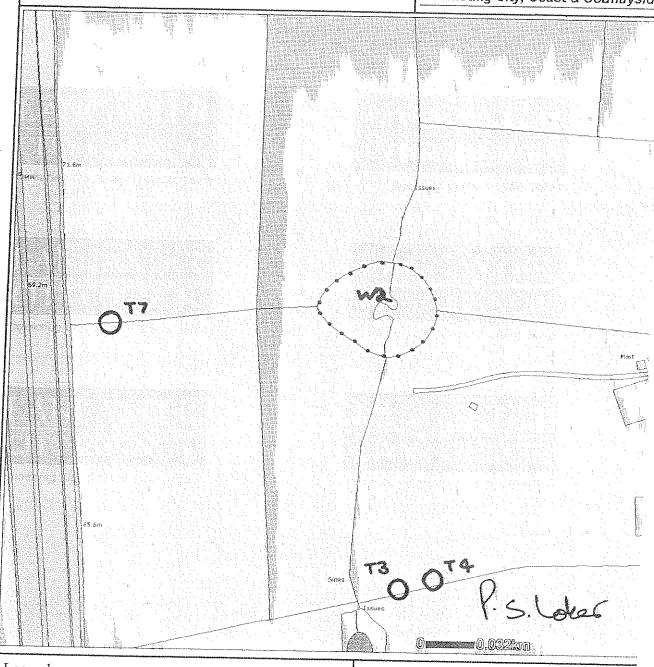
Map Infor	mation .	
Scale:	1: 2500	
Date:	12.2.2010	

North Copse - Tree Preservation Order no.467(2010)

Proposed Wind Turbine Project Site Lancaster University, Bailrigg Lane, Lancaster

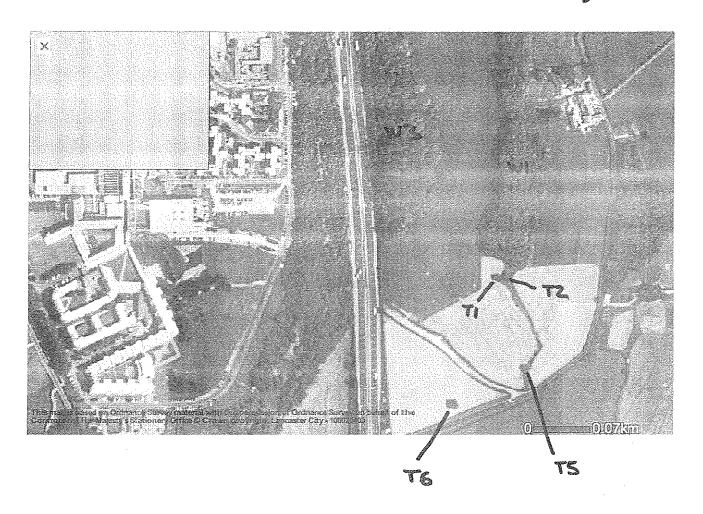
# LANCASTER CITY COUNCIL


Promoting City, Coast & Countryside



Legend

Map Inforn	nation
Scale:	1: 2457
Date:	12.2.2010





Proposed Wind Turbine Project Site Lancaster University, Bailrigg Lane, Lancaster

# LANCASTER CITY COUNCIL

Promoting City, Coast & Countryside



Legend

Aerial Photos 2000

Map Information		
Scale:	1: 2457	
Date:	12.2.2010	

#### 4

#### Tree Preservation Order no.467(2010)

Proposed Wind Turbine Project Site Lancaster University, Bailrigg Lane, Lancaster

# LANCASTER CITY COUNCIL

Promoting City, Coast & Countryside



Legend

Aerial Photos 2000

Map Infor	nation
Scale:	1: 3139
Date:	12.2.2010